

TDEM HARVEY BRIEFING

7:30 AM CDT Update Thursday, August 31, 2017

> Prepared by: Derek Giardino

West Gulf River Forecast Center

RFC Fort Worth

Unofficial Storm Total Rainfall (7 Days of Rain)

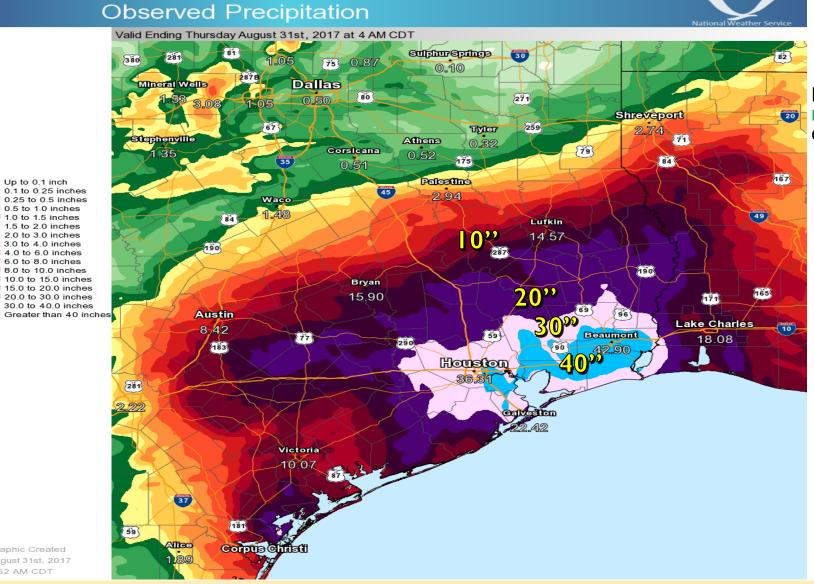
Post Hurricane Harvey



7 Day Point Rainfall **Amounts in Inches**

Harvey continued to produce record breaking rainfall totals of 45 to over 50 inches... with continued rainfall

SITE	RAINFALL
Cedar Bayou	51.88
Mary's Creek	50.04
Clear Creek	48.20
Berry Bayou	44.88
Goose Creek	43.87
Cheek Canal	43.11
Boondocks Road	41.86



Graphic Created August 31st, 2017

Up to 0.1 inch 0.1 to 0.25 inches

0.25 to 0.5 inches 1.0 to 1.5 inches

1.5 to 2.0 inches

2.0 to 3.0 inches 3.0 to 4.0 inches 4.0 to 6.0 inches 6.0 to 8.0 inches

8.0 to 10.0 inches 10.0 to 15.0 inches

15.0 to 20.0 inches 20.0 to 30.0 inches

30.0 to 40.0 inches



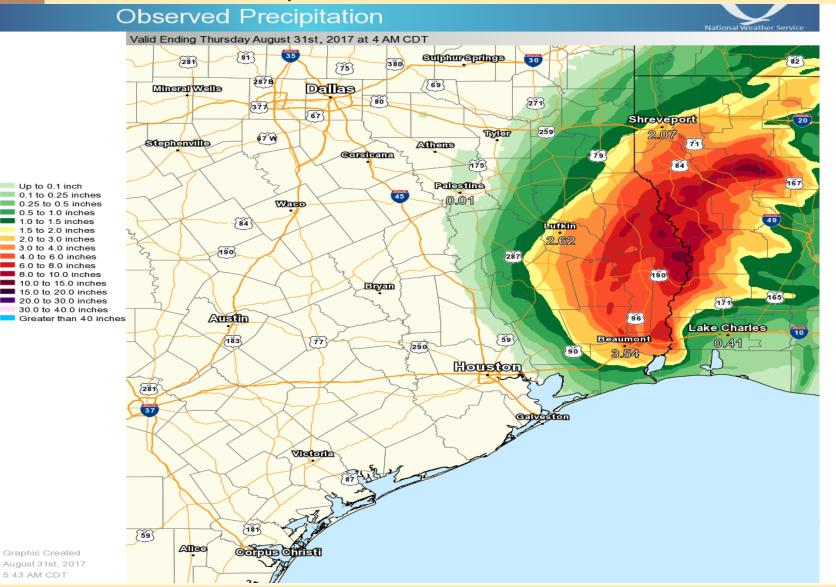
8/31/2017 8:26 AM

Updated 24 Hour Storm Total Rainfall

Post Hurricane Harvey

Up to 0.1 inch

Graphic Created August 31st, 2017 5:43 AM CDT





24 Hour Point Rainfall **Amounts in inches**

Updated rainfall amounts of 10-15+ inches were still common the past 24 hours.

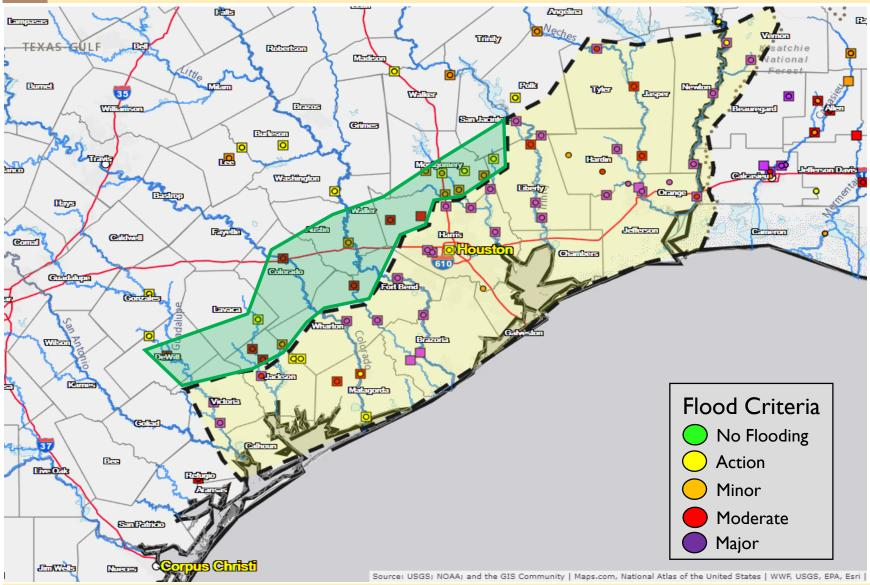
SITE	RAINFALL	
Bon Weir	7.1	
San Augustine	6.9	
Milam	6.5	
Dreka	6.2	
Rockland	5.3	

8/31/2017 8:26 AM www.weather.gov

MAJOR FLOOD IMPACT ZONE

Post Hurricane Harvey





Purple squares represent points that are forecast to reach MAJOR or RECORD flooding

Green zone is area that has crested and is below major. This area while still potentially inundated is receding below major impact levels

8/31/2017 8:26 AM www.weather.gov

When Will Major Flooding Recede?

Post Hurricane Harvey



Area	Waterway	Below Major Recession Date	Additional Info
Houston	Spring Creek	Receded	In minor flooding for today
	Cypress Creek	Later Today 8/3 I	Rapid Recession ongoing
	West Fork San Jacinto near Humble	Saturday 9/2	Is receding but to stay above major into weekend
SE Texas	Beaumont Area	Beyond Tuesday	Crest late Saturday around 18.5 feet (No Gage)
	Kountze	Sunday 9/3	Believe it has crested (Gage out)
	Trinity River	Monday 9/4	Livingston reducing releases, crest at Liberty today
Brazos River Area	Richmond	Beyond Wed. 9/5	Above record last year, still rising, crest ~56 feet Friday
	Brazoria County	Beyond next week	Probably the longest recession time
	Boling	Sunday 9/3	Above record now; will remain in moderate next week
	Sweeney	Beyond next week	May be part of the Brazos and Colorado Rivers
Lower Colorado River	Columbus	Receded	Drop out of flood Thursday night
	Wharton	Sunday 9/3	Broad crest now before beginning to fall this weekend
	Bay City	Major not forecast	Bump rise into moderate Saturday
Central Gulf Coast	Lavaca/Navidad River	Receded	Forecast to continue to fall
	Cuero	Receded	Continue to fall as two rivers meeting are falling
	Victoria	Saturday 9/2	Cresting now so conditions to improve later today
0/21/0017 004 454			<u> </u>

8/31/2017 8:26 AM www.weather.gov

